impacts of climate change, declining water quality and coastal THE GREAT BARRIER REEF, ITS FUTURE development are dominant threats to the Reef's future.

The diversity of life throughout the Great Barrier Reef is internationally-recognised as being of outstanding universal value, and has helped earn the area World Heritage status. This natural wonder houses the largest coral reef ecosystem

on Earth with a stunning array of habitats including coral

meadows, sponge gardens and deep oceanic waters.

cays, continental islands, mangrove forests, estuaries, seagrass

AND YOU

Almost the entire Great Barrier Reef ecosystem is included within two marine parks. The Australian Government's Great Barrier Reef Marine Park extends over 2300 kilometres and covers 344,400km². This Marine Park is complemented by the Queensland Government's Great Barrier Reef Coast Marine Park in adjacent Queensland waters.

Both provide the balance between protecting the Reef's ecosystems while supporting a wide range of ecologicallysustainable uses.

The Australian and Queensland governments are committed to the long-term health of the Reef and know its future depends on the actions we take now. Pressures such as the

WILL YOU NEED A PERMIT?

We all have a responsibility to protect the Reef for future

more important. While numerous steps are underway to

mitigate the threats and build resilience, you can do your bit

by using this map to understand the zoning rules and what's

allowed, by adopting Responsible Reef and Island Practices

when in the marine parks, and by reducing your carbon

footprint to support global action on climate change.

generations. As a user of the marine parks, your role is even

Most recreational visitors to the marine parks will not need a permit. The types of activities that require permits include installing structures and works such as moorings, using specific craft such as a hovercraft, most commercial activities such as tourist operations and some types of research. Permits are issued jointly by the Great Barrier Reef Marine Park Authority (the Authority) and Queensland Parks and Wildlife Service (QPWS), part of the Department of Environment and Science (DES). For more information, contact the Authority via assessments@gbrmpa.gov.au or visit www.gbrmpa.gov.au.

MARINE PARK ZONING EXPLAINED

Marine Park zoning is an important component in managing marine areas. It is a key strategy for improving the Great Barrier Reef's health and resilience and has been developed in a way widely considered to be best practice. A healthy and productive Reef provides substantial benefits to local communities and the wider economy

Zoning Plans are key pieces of legislation Reef users need to adhere to. The Australian Government's Great Barrier Reef Marine Park Zoning Plan 2003 and the Queensland Government's Marine Parks (Great Barrier Reef Coast) Zoning Plan 2004 define what activities can occur in which locations. The zoning plans provide for a range of ecologically sustainable recreational, commercial and research opportunities and for the continuation of traditional activities.

Each zone has different rules for what activities are allowed, what's prohibited and what requires a permit. Zones may also place restrictions on how some activities are conducted. Make sure you also check Special Management Areas on each map (see below), as they can change what's allowed in each zone. To safeguard the future health of the Reef, non-compliance with zoning rules is taken seriously and penalties apply. Rules for commercial fishing can differ to recreational fishing. Commercial fishers should consult the zoning plans for more information.

Here is an overview of the zones:

GENERAL USE (LIGHT BLUE) ZONE

The Light Blue Zone provides opportunities for reasonable use, while still allowing for the conservation of these areas

HABITAT PROTECTION (DARK BLUE) ZONE

Dark Blue Zones protect sensitive habitats by ensuring they are generally free from potentially damaging activities. Trawling is not permitted in Dark Blue Zones.

CONSERVATION PARK (YELLOW) ZONE

Yellow Zones allow for increased protection and conservation of areas while allowing for limited extractive use. Fishing is limited to one line and one hook per person, and trolling with a maximum of three lines per person and a total of six hooks is permitted (see fishing definitions).

BUFFER (OLIVE GREEN) ZONE

In Olive Green Zones, trolling for pelagic fish species is the only form of extractive activity allowed. Examples of pelagic species are marlin, trevally, mackerel, tuna, wahoo and cobia.

SCIENTIFIC RESEARCH (ORANGE) ZONE

Orange Zones allow for scientific research in areas undisturbed by extractive activities. One type of Orange

MARINE NATIONAL PARK (GREEN) ZONE

Green Zones are 'no-take' areas where extractive activities such as fishing or collecting are prohibited. Anyone can enter a Green Zone for low impact activities such as boating, swimming, snorkelling and sailing. Travelling through a Green Zone with fish on board is allowed, provided the fish were caught outside the Green Zone and your fishing gear is appropriately stowed or secured (see fishing definitions).

PRESERVATION (PINK) ZONE

Pink Zones are the most restrictive type of zone and are strictly 'no-go' areas. You cannot enter a Pink Zone without a permit and all extractive activities are strictly prohibited. Research may only occur in a Pink Zone with a permit.

COMMONWEALTH ISLANDS ZONE

There are 70 Commonwealth islands that together form the Commonwealth Islands Zone. They are the only land

Zone is shown on the maps as green with an orange outline. While public access is allowed, a permit or accreditation is required to conduct research in this type of Orange Zone. The second type of Orange Zone, shown as solid orange on the maps, is a Restricted Access Area and public access is not allowed. There are presently two of these Orange Zones, one adjacent to the Australian Institute of Marine Science near Townsville (Map 7) and the other at One Tree Island Research Station in the Capricorn Bunker Group (Map 18).

component of the Great Barrier Reef Marine Park. The Zone includes intertidal areas and extends down to the mean low water mark on these Commonwealth islands.

ESTUARINE CONSERVATION ZONE

(BROWN ON MAP)

The Estuarine Conservation Zone provides for the protection of estuarine areas of Queensland's Great Barrier Reef Coast Marine Park in a natural state while allowing the public to appreciate and enjoy the relatively undisturbed nature of those areas, maintain fisheries production and use, and provide for traditional fishing, hunting and gathering. Line fishing and crabbing are allowed in this zone.

19° 49.988' S 148° 18.734' E

Abbot 19° 50.558' S Point 148° 18.734' E

EXTRA PROTECTION: SPECIAL MANAGEMENT AREAS

Special Management Areas manage access or use of a specific area and are an additional layer of protection on top of zoning. There are different types of Special Management Areas across the marine parks and these are shown on the relevant zoning maps. Detailed boundary descriptions for the Special Management Areas are found in the Great Barrier Reef Marine Park Regulations 2019. You are strongly encouraged to get to know any Special Management Area requirements that apply to the area you are visiting. These Special Management Areas apply to this map:

Public Appreciation Area: Spearfishing is prohibited in the Conservation Park (Yellow) Zones that lie within the Whitsunday Public Appreciation Area. Limited spearfishing is permitted in the Light Blue and Dark Blue Zones that lie within the Public Appreciation Area (provided they are not part of a Queensland Fisheries spearfishing closure area). Harvest fisheries, such as commercial aquarium fish collecting, coral harvesting, beachworm harvesting and aquaculture operations, are also prohibited in the Conservation Park (Yellow) Zones within the Whitsunday Public Appreciation Area. Find a map that combines all the rules to clearly show where you can and can't spearfish in the Whitsundays at www.gbrmpa.gov.au. ocation of Maritime Cultural Heritage Protection

− − − Species Conservation (Dugong Protection) Area:

Designated over significant dugong habitat, these areas complement Queensland Fisheries legislation. In these areas commercial netting is restricted or prohibited. Contact Fisheries Queensland on 13 25 23 or visit www.fisheries.gld.gov.au for more detail. Some coastal headland areas have further restrictions on set mesh nets. See www.gbrmpa.gov.au.

Maritime Cultural Heritage Protection Area: A nationally-significant RAAF WWII aircraft wreck is protected in

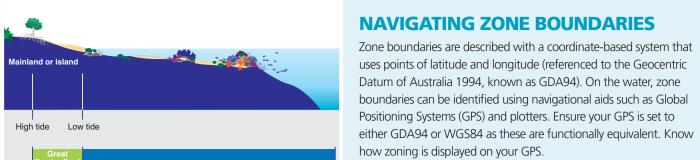
the Great Barrier Reef Marine Park offshore from Bowen. A one-kilometre-square special management area covering the main Catalina wreck and outlying artefacts is located 24 kilometres from Bowen in a General Use (Light Blue) Zone. The coordinates are noted on the map (right). Boaters can transit through the special management area, but

generally cannot stop unless in an emergency and cannot conduct any fishing activity or anchor. Apply for a permit from the Great Barrier Reef Marine Park Authority to conduct further activities, including monitoring.

THE WHITSUNDAYS PLAN OF MANAGEMENT

The Whitsundays Plan of Management covers some areas of this map. The Whitsunday Planning Area is marked by a thick unbroken purple line on the zoning map. Rules relating to motorised water sports, anchoring, mooring and vessel/aircraft restrictions are in place to protect locations and species vulnerable to high levels of use. **Motorised water sports are prohibited around most islands and reefs.** Visit www.gbrmpa.gov.au for more information.

MARINE PARK BOUNDARIES



Great Barrier Reef Marine Park

The Australian Government's Great Barrier Reef Marine Park extends seaward from the low water mark. The Oueensland Government's Great Barrier Reef Coast Marine Park lies adjacent and generally extends landward to the high water mark or extent of the tide. Most rivers, creeks, intertidal areas and estuaries are considered to be Queensland waters, as are internal waters like Hinchinbrook Channel. For a description of where this Marine Park boundary is located, particularly in areas such as river and creek crossings, see Schedule 2 of the

Marine Parks (Declaration) Regulation 2006 available from www.legislation.qld.gov.au. The two marine parks generally have complementary zoning This means activities that can occur in the Great Barrier Reef Marine Park (Commonwealth) are also allowed in the adjacent Great Barrier Reef Coast Marine Park (Queensland). Some Great

Barrier Reef Coast Marine Park zones extend into estuaries or

mangrove forests — these are shown on the zoning maps.

of the Great Barrier Reef Marine Park Zoning Plan 2003 describes zone boundaries for the Great Barrier Reef Marine Park. Schedule 1 of the Marine Parks (Great Barrier Reef Coast) Zoning Plan 2004 describes zone boundaries for the Great Barrier Reef Coast Marine Park. Please note that the coordinates do not change, even if coastal features near them – such as sand spits or river mouths – Find detailed zoning rules for the Great Barrier Reef Marine Park

at www.gbrmpa.gov.au, or the Great Barrier Reef Coast Marine

A number of products are available to help you determine zone

boundaries. This map marks key coordinates for the Green and

number of formats on the Authority's website.

possible for ease of navigation.

Pink Zones. You can download all zone boundary coordinates in a

Even without a GPS, you can still determine your position relative to

most coastal zone boundaries. Green Zones close to the coast are

mostly simple shapes and boundaries can usually be lined up with

recognisable coastal features such as headlands. Zone boundaries

have also been oriented north, south, east and west as much as

You need to be aware that the coast is a natural feature which may

change due to climatic influences and other natural factors. The

primary reference for zone boundaries is the legislation. Schedule 1

An artificial fly

Park at www.des.qld.gov.au.

RECREATIONAL FISHING GUIDE

Note: Special Management Area (SMA) rules also apply to fishing. This guide must be read in conjunction with Special Management Area information provided on these maps, as SMA requirements can change what's allowed in each zone.

Trolling Trolling is line fishing that occurs behind a vessel that is underway. A vessel is considered underway only if it is being propelled through the water in a forward direction (whether by engine, sail or human power) and the vessel is not adrift. **Line fishing** A maximum of three hand-held rods or handlines and six hooks per person is allowed when line fishing in the General Use (Light Blue), Habitat Protection (Dark Blue) and Estuarine Conservation Zones. In Conservation Park (Yellow) Zones, all fishing – other than trolling – is restricted to limited line fishing, which means using a maximum of one hand-held line or rod

per person with a maximum of one hook. One hook One hook can be:



(each of which is in contact with at least





A bait jig of no more than six hooks

Gear that is used for fishing must be stowed or secured while in a zone where the use of the equipment is not permitted. For example, you can travel through the Marine National Park (Green) Zone with fishing gear on board provided that all fishing lines are stowed or secured – that is – any line or hand-held rod is rendered inoperative and stowed or secured inboard the boat and completely out of the water.

If a vessel is navigating through a zone where the use of trawl equipment is prohibited, equipment must be stowed or secured in accordance with the Great Barrier Reef Marine Park Regulations 2019. Commercial fishers should consult the zoning plans or contact the Authority or QPWS for more information.

RECREATIONAL FISHING, SPEARFISHING, CRABBING, BAIT NETTING AND COLLECTING Line fishing and trolling

Maximum three lines with a combined total of six hooks per person. Trolling must occur behind a vessel that is underway)

✓ In General Use (Light Blue), Habitat Protection (Dark Blue)

and Estuarine Conservation Zones

✓ In Conservation Park (Yellow) Zones – **Limited line fishing**

(one line, one hook – see diagrams above) ✓ In Conservation Park (Yellow) Zones – trolling with

maximum three lines and combined total of six hooks

✓ In Buffer (Olive Green) Zone trolling for pelagic fish species is the **only form of fishing allowed**. Seasonal closures apply in the Ribbon Reefs Buffer Zone

Bait netting

✓ In General Use (Light Blue), Habitat Protection (Dark Blue), Conservation Park (Yellow) and Estuarine Conservation Zones X Prohibited in all other zones

X Prohibited in all other zones

Crabbing (trapping) (Maximum of four pots, dillies, collapsible traps per person) ✓ In General Use (Light Blue), Habitat Protection (Dark Blue),

Conservation Park (Yellow) and Estuarine Conservation Zones

Limited spearfishing X Prohibited in all other zones (Limited spearfishing means fishing with a spear or speargun not using a

powerhead, a firearm, a light or underwater breathing apparatus other ✓ In General Use (Light Blue), Habitat Protection (Dark Blue)

(The taking of an animal or plant by hand or hand-held implement that is

coral) can be taken in General Use (Light Blue), Habitat

Protection (Dark Blue), Conservation Park (Yellow) and

Estuarine Conservation Zones, except when collecting bait

✓ Generally no more than five of any one species (except)

not motorised or pneumatically or hydraulically operated)

or oysters for immediate use or consumption

X The collection of coral (alive or dead) is strictly

prohibited throughout the marine parks

★ All collecting prohibited in all other zones

and Estuarine Conservation Zones ✓ In Conservation Park (Yellow) Zones that are **not** declared

Public Appreciation Special Management Areas ➤ Prohibited in Conservation Park (Yellow) Zones declared

Public Appreciation Special Management Areas X Prohibited in all other zones

In all zones where fishing is allowed, Queensland Fisheries legislation (e.g. size and bag limits, gear restrictions, protected species, closed seasons) also applies. Contact Fisheries Queensland for more detail. See the contact section on this map or visit your local Queensland Boating and Fisheries Patrol office.

SPECIAL NOTE: SPEARFISHING IN THE WHITSUNDAYS

As mentioned in the Special Management Area section, spearfishing is permitted in the General Use (Light Blue) Zone and Habitat Protection (Dark Blue) Zone in the Whitsundays Public Appreciation Area, provided they're not part of a Fisheries Queensland spearfishing closure area. Spearfishing is prohibited in the Conservation Park (Yellow) Zones that lie within the Whitsundays Public Appreciation Area. Find a map that combines all the rules to clearly show where you can and can't spearfish in the Whitsundays at www.gbrmpa.gov.au.

BE PEST FREE

Our precious Great Barrier Reef World Heritage islands are among the most pest-free islands in the world. They need your help to stay this way. Before you visit, please check that your boat, clothing, footwear and gear are free of soil, seeds, parts of plants, eggs, insects, spiders, lizards, toads, rats and mice.

• Unpack your camping gear and equipment and check it carefully, as pests can hide here • Clean soil from footwear and gear as invisible killers such as viruses, bacteria and fungi are carried in soil

• Check pockets, cuffs, and hook-and-loop fasteners (e.g. Velcro) for seeds.

While you're on the islands; remove soil, weeds, seeds and pests from your boat, gear and clothes before moving to a new site. Wrap seeds and plant material, and place them in your rubbish.

Everyone in Queensland has a general biosecurity obligation to minimise the risks posed by their activities. This includes the biosecurity risk of introducing and spreading weeds and pests to island national parks.

ANCHORING AND MOORING



When anchoring or mooring, it's important to protect fragile habitats and avoid anchoring on coral – look for sand instead (see the Responsible Reef and Island Practices section on this map). In some high-use areas, public moorings are available. These blue beehive-shaped buoys are used on a first-come first-served basis – no booking is needed, but time limits apply. Designed to suit different-sized vessels, the colour-coded band and information on the buoy and the pick-up line helps you determine if it will be suitable for your vessel. Penalties and rules prevent misuse of public moorings. Visit www.gbrmpa.gov.au.



markers as a mooring. Penalties apply. While no-anchoring areas are generally permanent, temporary coral bleaching has occurred. Please observe no-anchoring areas

of dugong, separate a dugong and her calf, or restrict their

use of light around nesting and hatching areas, including

Fisheries Queensland for information about responsible

Islands and cays within the Great Barrier Reef support breeding

dozens of island-based bird species. Many of these populations

important feeding and resting area for migrating international

seabirds and shorebirds. Even slight disturbances to breeding

Land and launch boats away from seabirds or shorebirds

Stay well clear of nesting and roosting birds and never try to

• Closures are in place at some islands to protect coastal birds.

www.des.qld.gov.au for closures. Check for regulatory

touch them, their chicks or eggs, or scare them off their nests

seabird populations, several resident shorebird species and

are under pressure. The World Heritage Area is also an

birds can stop them from successfully raising chicks.

Refer to the 'Find a park or forest' section at

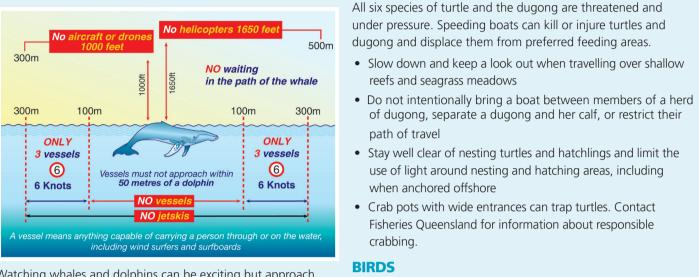
signage on islands before landing.

wherever they are placed. On this map, no-anchoring areas are associated with Border, Daydream, Hayman, Hook, Black, Dumnell, Haslewood, South Molle, Whitsunday and Langford islands, and Bait Reef. **Note:** the no-anchoring areas at Bait No-anchoring areas are in-place in some high-use locations to Reef and Manta Ray Bay, Hook Island are unmarked. Visit www. further protect fragile coral. Generally they are marked with reef gbrmpa.gov.au for mooring and no-anchoring area locations.

HOW TO BEHAVE AROUND MARINE ANIMALS

The Great Barrier Reef is a refuge for many marine animals of conservation concern. For a number of species, the Reef is vital for their survival and recovery. You can help protect these species by following these Responsible Reef and Island Practices. To report sick, injured or stranded marine animals phone DES Hotline 1300 130 372.

WHALES AND DOLPHINS



Watching whales and dolphins can be exciting but approach distances must be respected both for the animals' safety and your own. In the Whitsunday whale protection area, vessels must stay 300 metres away from a whale.

- particularly May to September Slow down to minimise the risk of collision and do not
- dolphins, or restrict their path of travel Let the whale or dolphin control the encounter — never to
- Avoid disturbing mothers and their calves and do not approach closer than 300 metres to a whale calf or 150 metres to a dolphin calf.

WHALES IN THE WHITSUNDAYS

The Whitsunday area is an important calving ground for humpback whales between May and September each year. Most of the water around the islands is part of the Whitsunday whale protection area designated under the Great Barrier Reef Marine Park Regulations 2019. Marked by a dark blue dashed line on the map, this area is designed to minimise disturbance to these vulnerable animals. Within the whale protection area, vessels must not approach within 300 metres of a whale. Commercial whale watching activities are also prohibited. Visit www.gbrmpa.gov.au for more information. In addition to this, an Area of Special Interest for whales is declared in the same area under Queensland Government legislation. For more information visit www.qld.gov.au.

VISITING ISLANDS AND COASTS

The Great Barrier Reef World Heritage Area includes around 1050 islands, ranging from high continental islands to sandy or coral cays. Some periodically change shape and size and many of these islands are national parks. These islands and the beaches, along with many mainland coastal areas, are places where birds roost and nest and where marine turtles lay their eggs. Many islands are available for you to explore responsibly whether camping or walking. QPWS manages all national park islands, from highly-visited inshore islands to remote coral cays of the outer Reef. Contact QPWS for more information.

The greater Whitsundays area encompasses six national parks: Whitsunday Islands National Park: Comprising a series of hilly islands dotting aquamarine waters of the scenic Whitsunday passage, Whitehaven Beach — on Whitsunday Island — is from Tongue Bay, on Whitsunday Island, for spectacular views. See the Ngaro people's precious rock art at Nara Inlet, on Hook Island. Camping is permitted on Whitsunday, Hook and Henning islands. Molle Islands National Park: In the heart of the Whitsundays,

pockets of rainforest. Enjoy stunning views along South Molle's numerous walking tracks. Camp in scenic settings on South Molle, North Molle, Planton, Denman, Tancred and Long islands. **Lindeman Islands National Park:** With well-maintained tracks

traversing Lindeman and Seaforth islands, the northern waters of these outer islands are usually clearer for snorkelling. Birdlife

experience and a quiet retreat, Gloucester Island's Bona Bay has the largest campground, facilities and good anchorage. Camping is also permitted on Armit and Saddleback islands.

most northerly national park island in the Whitsundays. It's a major nesting site for green and flatback turtles, and an important

SIGNIFICANT BIRD SITES AND SEABIRDS

A number of islands and rocks in the Whitsundays are important for seabirds, shorebirds and several migratory species. Access to these areas may have seasonal or permanent restrictions (see table below).

Armit Island (southern beach only) Armit Islets (No 1) Double Cone Island (western island only) Grassy Island (southern beach only) Shaw Island (beach east of Burning Point) South Repulse Island (western beach only)		6 knots: 1 October–31 March
Bird Island		6 knots: all year
East Rock Edwin Rock	1 October–31 March	6 knots: 1 April–30 September
Olden Rock (south of Olden Island)	1 October–31 March	
Please note: A Preservation (Pink) Zone surrounds E	shelby and Little Eshelby islands and enteri	ng this zone is not allowed without a permit.



ZONING MAPS ONLINE

You can access all zoning maps electronically at www.gbrmpa.gov.au and download the PDF files.

protection markers, which are white pyramid-shaped buoys with blue marine parks labels. Do not tie up to, or use reef protection

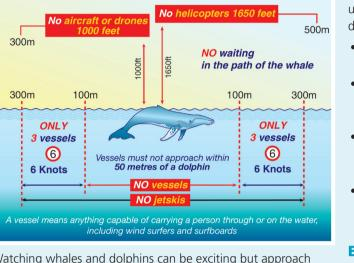
no-anchoring areas may be located where damage such as

TURTLES AND DUGONG

reefs and seagrass meadows

when anchored offshore

path of travel



Be alert and watch out for whales and dolphins at all times,

- intentionally bring a boat between a pod of whales or
- to round up or herd, or try to get dolphins to bowride

THE WHITSUNDAYS AREA renowned for its pure white silica sand and crystal-clear water. Walk

South Molle is the largest in the group. This island group is renowned for white sandy beaches, extensive grassy knolls and

is prolific. The sunset over Neck Bay and views from Lindeman's Mount Oldfield can be spectacular. Camping is permitted on Lindeman and Shaw islands. Gloucester Islands National Park: Offering a more remote

Repulse Islands National Park: Protecting three islands south of Cape Conway, it overlooks the Lindeman Islands. Camping is permitted on South Repulse Island only.

Holbourne Island National Park: An isolated island, this is the breeding habitat for several bird species. Camping is not permitted.

LOCATION OF BIRD SITE NO ACCESS VESSEL SPEED LIMITS





sed bne ylno pninoz ot ebiup a sa bebnesini si qam sidT :sresu qam rot eston trastroqml **QUEENSLAND** 120 000 Island Edition Whitsunday Group CORAL SEA

Great Barrier Reet

and Wildlife Service should be contacted for clarification of any matter.

Barrier Reef Coast Marine Park. The Great Barrier Reef Marine Park Authority or Queensland Parks

and Schedule 1 of the Marine Parks (Great Barrier Reef Coast) Zoning Plan 2004 (Qld) for the Great

of the Great Barrier Reef Marine Park Zoning Plan 2003 (Cth) for the Great Barrier Reef Marine Park

no legal effect. It is not a substitute for the zone boundary descriptions provided in Schedule 1

Australian Government

PARK AND GREAT BARRIER REEF COAST MARINE PARK YOUR GUIDE TO THE GREAT BARRIER REEF MARINE

AAM DNINOS WARINE PARKS

Whitsunday Group

HELP PROTECT THE REEF The Great Barrier Reef ecosystem is at a crossroads and the actions we take now will determine its long-term future. There are significant challenges ahead for the Reef to remain one of the world's healthiest ecosystems. Pressures such as impacts from climate change and declining water quality will largely dominate the Reef's future health. How the Reef responds will depend on its ability

to withstand and adapt to these pressures and the actions we each take. Before heading out to the marine parks, or to an island, run through the following checklists and refer to the Responsible Reef and

Island Practices section on this map for information that will help you protect these special places. **FISHING** know what's allowed one hook Know which species are protected and no-take

NOITIGE UNAUSI

BOATING Plan where you are going and Plan where you are going and Leave your domestic animals

- the Eye on the Reef app

Oil spills:

Marine animal strandings:

1800 017 116 (Fisheries Queensland)

DES Hotline 1300 130 372

bag and size limits and any additional regulations Bring a sturdy bag or container Slow down over seagrass to take rubbish home

Know any additional Special

Have a zoning map and cross

Ensure your motor is well maintained, safety gear packed and all in good working order

REPORTING MARINE PARK AND NATIONAL PARK OFFENCES

- Observe best island practice guidelines Know any anchoring or mooring Manager Know where seasonal closur
- rules and responsible practices are in place to protect species (Stay on marked tracks Bring gas or fuel stove for cooki
 - Carry sufficient water

Bring a sturdy bag or contain

CAMPING OR WALKING

REE ZOUING

Breaches of marine parks and island national parks rules can have serious environmental impacts and can compromise Reef health and resilience. We take non-compliance seriously – patrols run day and night and significant penalties apply for breaking the rules.

neadows and near coral reefs

Ph: 1800 380 048 (24-hour) Web: www.gbrmpa.gov.au/report-an-incident All reports are taken seriously and investigated.

REPORT SUSPECTED ILLEGAL ACTIVITY

THER IMPORTANT 24-HOUR REPORTING CONTACTS

Search and rescue: 1800 641 792 (Australian Maritime Safety Authority)

1800 641 792 (Australian Maritime Safety Authority) **Vessel collisions or groundings:** 1800 641 792 (Australian Maritime Safety Authority)

Fisheries offences (size/bag limits, gear offences):

CONTACTS

Email: info@gbrmpa.gov.au

Web: www.gbrmpa.gov.au

OTHER CONTACTS

GREAT BARRIER REEF MARINE PARK Ph: (07) 4750 0700

GREAT BARRIER REEF COAST MARINE PARK AND ISLAND NATIONAL PARKS

Department of Environment and Science **Ph:** 13 QGOV (13 74 68) **Email:** info@des.qld.gov.au Web: www.des.qld.gov.au

Ph: (02) 6279 5000 **Web:** www.amsa.gov.au

Report tagged fish: 1800 077 001

Fisheries Queensland Ph: 13 25 23 Web: www.daf.gld.gov.au **Australian Maritime Safety Authority**

RESPONSIBLE REEF AND ISLAND PRACTICES ACROSS THE WORLD HERITAGE AREA

Observing zoning rules is one way you can help to look after the Reef. By following Responsible Reef and Island Practices you will also help to maintain the World Heritage Area in good shape into the future. They are common sense and apply regardless of where you visit. To learn about more ways to help the Reef and islands go to www.gbrmpa.gov.au or www.des.qld.gov.au.

ANCHORING AND MOORING

Dropping an anchor on coral takes seconds to damage or destroy and many years for it to rebuild.

 Use public moorings where available and observe no-anchoring areas - they are there to protect coral Where possible, anchor in sand or mud

Take only the fish you need

• Do not use pest or non-native fish

Always ensure your boat is well

board knows where it is stowed

seagrass beds and beaches

and www.msq.qld.gov.au

equipment readily available.

DIVING OR SNORKELLING

particular watch your fins

check your gear is secure

making loud noises.

marine wildlife.

any you find

the bin.

national park islands

RESPECT OTHERS

noise you are making

ponsible and 'reef smart' way.

sea country.

• Be mindful of all marine life. Do not

Rubbish such as discarded fishing line

or other gear, plastic bags and bottles

and polystyrene foam are having an

• Take all rubbish back to the mainland

with you — there are no bins on

Try to match your activities to the

environment around you and be

Slow down around shallow coral reefs,

For information on vessel sewage

the correct gear and have spill response

maintained. Carry all necessary safety

for bait. Choose locally caught bait

minimise injury

- always display your campsite tag away from corals and other fragile Use non ash-producing fuel stoves for cooking. Open fires are not permitted marine environments. Suitable areas often show up as flat and smooth on on national park islands. your sounder
- WHEN VISITING NATIONAL Use your sand anchor and reef pick appropriately to minimise damage
- Use only as much chain as you need to Fires are prohibited in the island hold the vessel without compromising national parks adjoining intertidal areas

Obtain your camping permits from

QPWS before visiting the islands.

www.qld.gov.au/camping or by

phoning 13 QGOV (13 74 68)

Camp only in designated campsites and

You can book online at

- Keep watch to make sure the anchor is • Leave your pets at home. Domestic animals are not permitted on national park islands and all adjoining beaches and tidal lands
- or rodents from your camping gear, Return all undersized or unwanted fish clothes and shoes before visiting an to the water carefully and quickly to Always use toilets where provided.

Remove aliens such as seeds, insects

Where there are no toilets, walk at

least 100 meters from campsites or

products as imported bait can increase watercourses and bury all faecal waste the risk of introducing disease or pest at least 15 centimetres deep • Respect the islands. Do not graffiti facilities, headlands or other natural

and cultural attractions

• Check if generators or compressors are permitted at the site you intend to visit equipment and make sure everyone on and the conditions that apply. On most islands they are not permitted.

WHEN WATCHING WILDLIFE

- If you need to dispose of sewage at sea,
 Avoid using strong lights, making loud do so well away from reefs and islands. noises or moving suddenly near nesting
- seabirds and turtles regulations visit www.gbrmpa.gov.au Allow native animals to find their own food — do not leave food or scraps Refuel on shore wherever possible. Use

around your campsite. Feeding wildlife

BE CROC WISE IN CROC

is prohibited.

buoyancy control over sand patches and from the sea. They can occur along some

- Avoid standing on, leaning on, holding
 Estuarine crocodiles live mainly in tidal reaches of rivers, as well as in fresh water sections of lagoons, swamps and Before approaching a reef, practise waterways up to hundreds of kilometres
- in offshore areas far from the coast. touch, prod or chase them and avoid Obey crocodile warning signs. They are there for your safety and protection

beaches, around islands and cays and even

metres back from the water's edge and never stand on logs or branches overhanging the water Never clean fish or discard fish scraps

When fishing, always stand a few

near the water's edge or at boat ramps increasingly devastating impact on our Camp at least 2 metres above the high water mark and at least 50 metres from Stow your rubbish onboard and collect

the water's edge

• Be more aware of crocodiles at night and during the breeding season, September to April.

SAFETY WARNINGS When at home, recycle what you can and ensure all other rubbish ends up in Protect yourself from biting insects and wear insect repellent.

Marine stingers (jellyfish) may be present

all year, and are prevalent from October

to May. Wear protective clothing. Heed

particularly conscious of the amount of www.marinestingers.com.au. Estuarine crocodiles live in areas covered Learn about and respect Traditional

stinger safety advice and visit

by this marine parks zoning map. Owner culture and their connections to For more tips on how to be croc wise in croc country visit www.des.qld.gov.au.

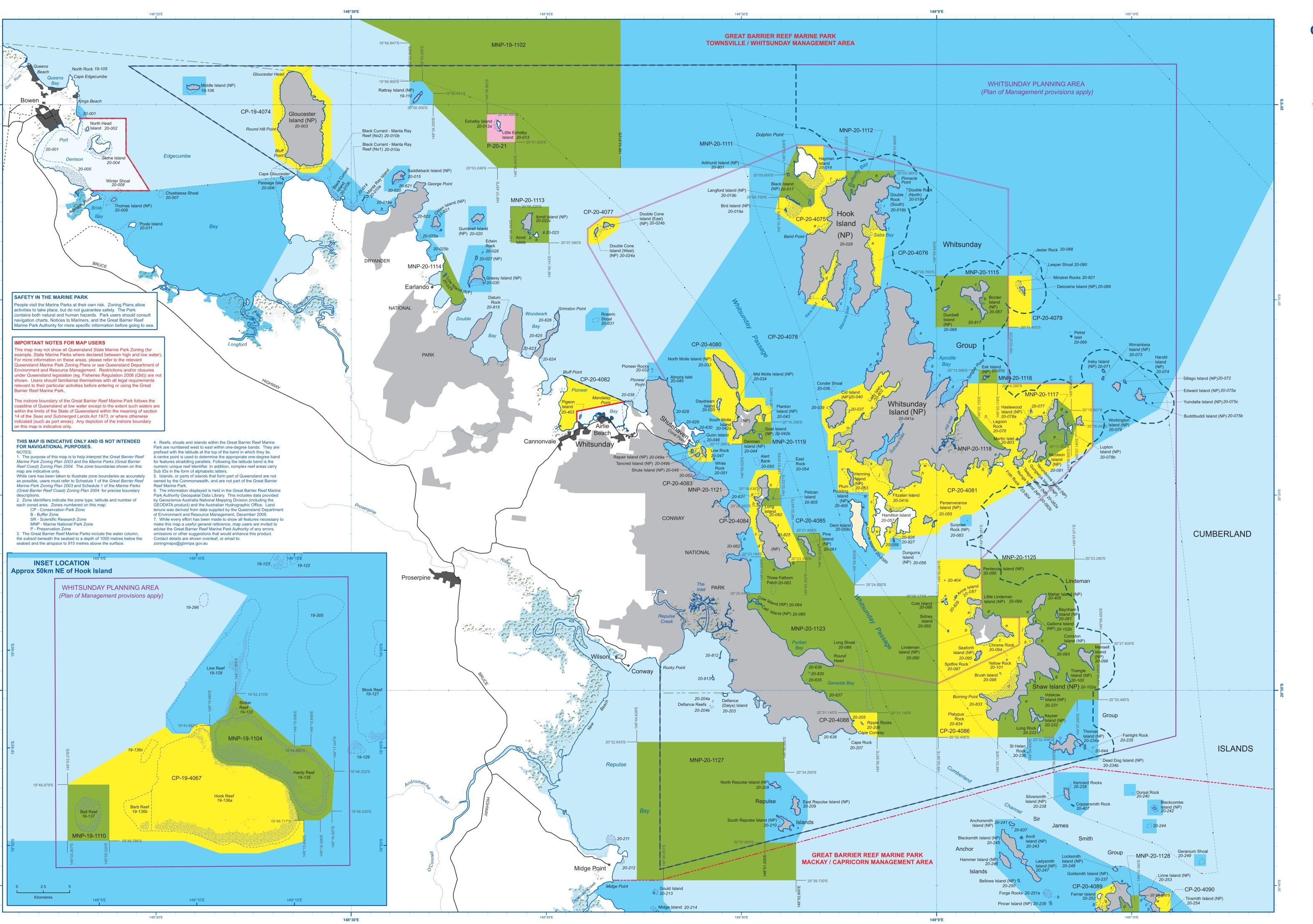


eritage Area, it is important to enjoy them in a



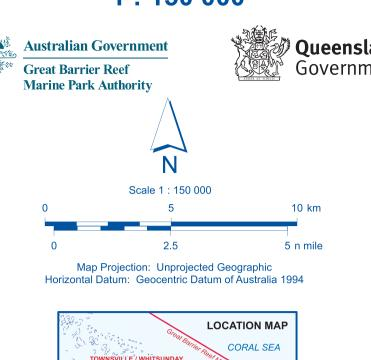






Great Barrier Reef Marine Parks Zoning

Whitsunday Group - Island Edition 1: 150 000





Bommie / Rock

Reef Flat

Indicative Reef boundary

Coastline

River

Mangrove

Backshore

Population centres (to scale, symbolised)

Major road / Minor road (sealed, unsealed)

National Park / Conservation Tenure

Special Management Areas

Species Conservation
(Dugong Protection) boundary

That part of the Whitsundays Public Appreciation Special Management Area that is in the Conservation Park Zone must not be used or entered for any of the following purposes:

• limited spearfishing;

• the conduct of harvest fishery;

• aquaculture operations.

Public Appreciation boundary

	s Theorem	Permit	Conservation 5	Buffer 5	Ress, Scientif	Manie Natio	Presentati
Aquaculture	Permit	Permit	Permit '	×	×	×	×
Bait netting	~	1	✓ ²	×	×	×	×
Boating, diving, photography	~	1	V	\	✓ ³	1	×
Crabbing (trapping)	~	1	✓ ⁴	×	×	×	×
Harvest fishing for aquarium fish, coral and beachworm	Permit	Permit	1 Permit	×	×	×	×
Harvest fishing for sea cucumber, trochus, tropical rock lobster	Permit	Permit	×	×	×	×	×
Limited collecting	✓ 5	✓ ⁵	✓ 5	×	×	×	×
Limited spearfishing (snorkel only)	1	1	✓ 1	×	×	×	×
Line fishing	✓ 6	✓ 6	✓ 7	×	×	×	×
Netting (other than bait netting)	~	4	×	×	×	×	×
Research (other than limited impact research)	Permit	Permit	Permit	Permit	Permit	Permit	Permit
Shipping (other than in a designated shipping area)	~	Permit	Permit	Permit	Permit	Permit	×
Tourism programme	Permit	Permit	Permit	Permit	Permit	Permit	×
Traditional use of marine resources	✓ 8	✓ 8	✓ 8	√ 8	✓ 8	✓ 8	×
Trawling	1	×	×	×	×	×	×
Trolling	✓ 6	✓ 6	✓ 6	✓ 6,9	×	×	×
1. Restrictions apply to aquaculture, spearfishing Conservation Park Zone. 2. No take of bream, flathead or whiting by comm 3. Except for One Tree Island Reef (SR-23-2010) are closed to public access and shown as orar an orange outline. 4. Limited to 4 catch apparatus per person (eg. cf. By hand or hand-held implement and generally 3. Maximum of 6 hooks attached to no more than 7. Limited to 1 hook attached to 1 hand-held rod of fishing vessel. 3. Apart from traditional use of marine resources	ercial bai and Aust ige, all oth rab pots, o no more 3 hand-h or handlin in accorda	t netters. ralian Ins ner Scien collapsible than 5 of eld rods e e per per ance with nit is requ	titute of M tific Rese e traps or a specie or handlin son. Only s.211 of ired.	Marine Sci arch Zone dillies). s. nes per pe	ience (SF es are sh erson. etached f	R-19-2008 own as gi	3) which reen with mmercial
Traditional Use of Marine Resources Agreemel Pelagic species only. Seasonal Closures apply			ark Zanin	g Plan 20	03 and F	2	

WARNING

This map must not be used for marine navigation.
Comprehensive and updated navigation information should be obtained from published hydrographic charts.